

Foss Park





Design Challenges

Park edge area that requires physical noise/ pollution barrier

Current playground is located at an exposed area Main noise/pollution sources

Required barrier

Park area **most** exposed to noise and pollution

Park area **less** exposed to noise and pollution

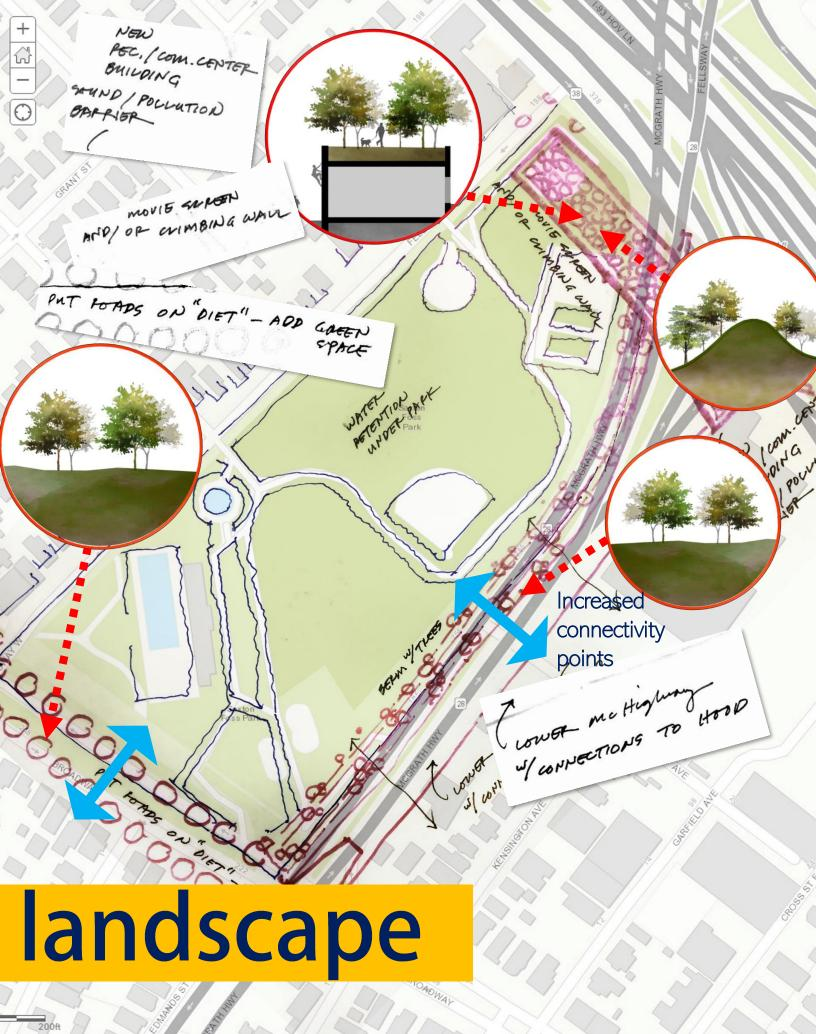
Proposec land uses

- COMMUNITY CARDEN ON ALL ROSSIBLE Free SPACES. - TREES ALL ADOUND HE WALK DATUS FOR NOISE AND AIR POLIUTION MUBSITION

- Picknic arcers

- PLACES FOR Grafiti AND MAYBE ROCK CIIMbing WAlls.

7- WORKOUT APEAS (AROUND WE HE EIDS PART AREAS) PART AREAS) [All these ideas were from DAVID AND AIDAN. MINH FROM DAVID AND AIDAN. MINH MINORS, from the CONNUNITY MINORS, from the PARE] Huat use the PARE]





Multi-purpose sports building-as barrier

SCHEME B

STE SOLE NOT

WALL SOLID GRAFFITI

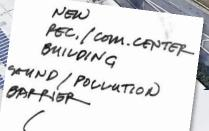
-99A

TAR



111 11 11 11 111 111





Teth JUNTAL III.

Multi-purpose sports building-as barrier

SCHEMERA





Multi-generation park + climbing berm

visioning




Multi-generation Graffiti along McGrath

Barrier ideas



Clear climbing walls along McGrath

Barrier ideas



Community garden+ terraced berm

visioning



Family picnic areas

visioning 20 K

"LOWER MC Highway "CONNECTIONS TO HOOD

in

pec, loon on vor a

POUV

